

570H



# APPENDIX C

Typical Chalk core logs with examples of weathering and CIRIA grade

Ø

al.

ю. Э 

# APPENDIX D

CABLE PERCUSSION DRILLING: LOGGING U100 CHALK SAMPLES

<mark>r linno re</mark>

C

APPENDIX E Sonic drilling in chalk This free online appendix supplements the book

### Logging the Chalk

ISBN 978-184995-098-5

which can be ordered from

 $http://www.whittlespublishing.com/Logging\_the\_Chalk$ 



A high resolution version can be obtained from the publisher for a modest charge.

www.whittlespublishing.com

# Logging the Chalk

### $\mathsf{APPENDIX}\ \mathsf{C}$

TYPICAL CHALK CORE LOGS WITH EXAMPLES OF WEATHERING AND CIRIA GRADE

## APPENDIX D

CABLE PERCUSSION DRILLING: LOGGING U100 CHALK SAMPLES

## APPENDIX E

SONIC DRILLING IN CHALK

Rory N. Mortimore Managing Director, ChalkRock Limited, East Sussex, UK Emeritus Professor of Engineering Geology, University of Brighton



Whittles Publishing

Published by Whittles Publishing, Dunbeath, Caithness KW6 6EG, Scotland, UK

www.whittlespublishing.com

© 2014 Rory N. Mortimore

All rights reserved. No part of this publication may be reproduced, stored in a retrieval system, or transmitted, in any form or by any means, electronic, mechanical, recording or otherwise without prior permission of the publishers.

# APPENDIX C

### TYPICAL CHALK CORE LOGS WITH EXAMPLES OF WEATHERING AND CIRIA GRADE

# TYPICAL CHALK CORE LOGS AND EXAMPLES OF WEATHERING

Table C1 gives some characteristic properties and geophysical profiles of typical Chalk core logs and Figures C1–C19 show typical Chalk core logs with examples of weathering and CIRIA grade.

#### EXAMPLE CORE SETS FROM EAST LONDON

Selected parts of three sets of cores from East London with their graphical core logs are illustrated here as an aid to distinguishing between CIRIA grades A, B and C.

#### Core set 1 for Borehole 5a

Example of a typical Chalk core starting in relatively unweathered CIRIA grade B chalk passing down into CIRIA grade C chalk with filled fractures (Figures C5a1–C5a18).

#### Core set 2 for Borehole 5b

The second set of cores illustrate the change from filled open >3 mm, fractures (CIRIA grade C) to moderately stained slightly open <3 mm (CIRIA grade B) (Figures C5b1–C5b6).

#### Core set 3 for Borehole 5c

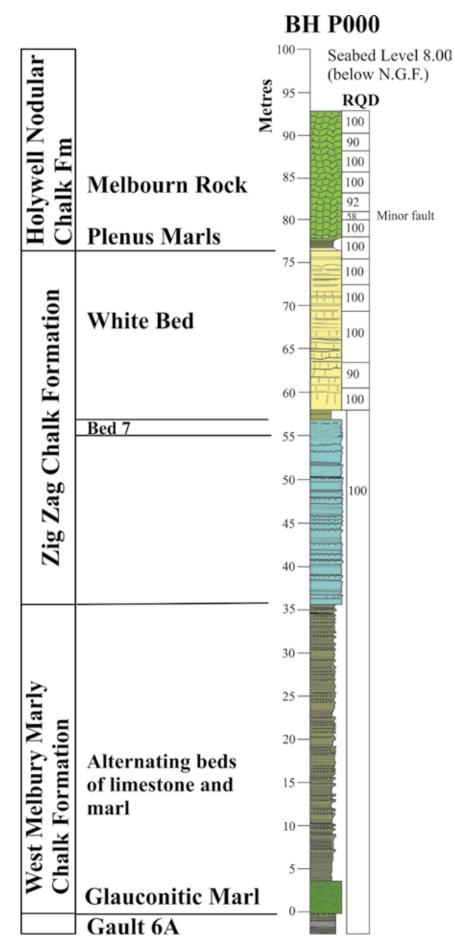
The third set of cores illustrate the change from filled open >3 mm fractures (CIRIA grade C) to moderately stained slightly open <3 mm (CIRIA grade B) and then grade A with very large flints (Figures C5c1–C5c10).

#### **C**ORE PREPARATION

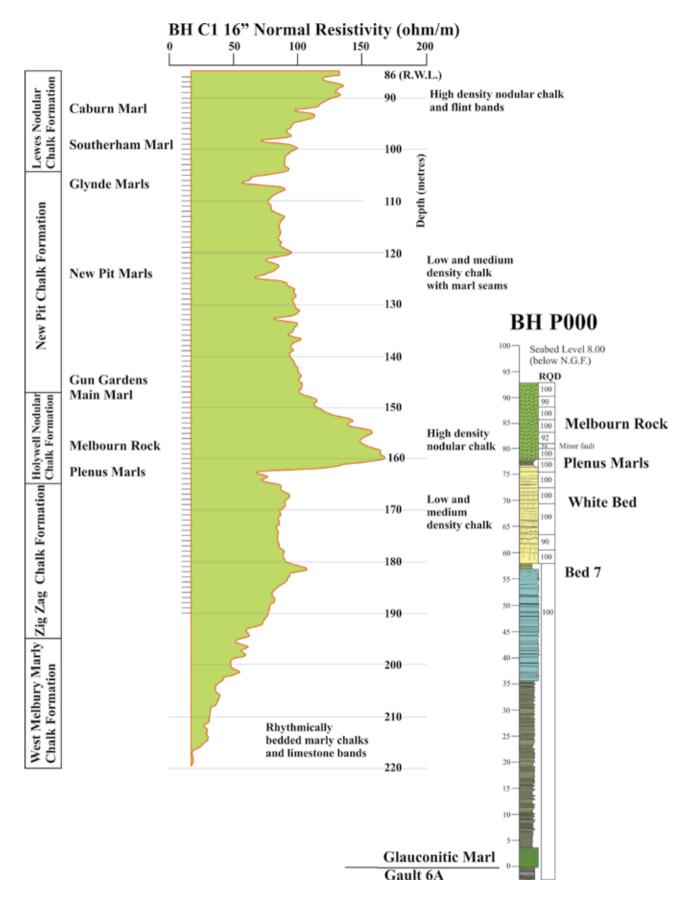
It is essential to clean chalk core to obtain the necessary geological detail. For much of the White Chalk Subgroup, scraping the putty skin away is usually adequate. In some instances it is also necessary to wash the core clean (using a squeezy bottle, for example). For the West Melbury Marly Chalk Formation and parts of the Zig Zag Chalk Formation, even washing the core may be inadequate and, having been washed, the core needs to dry for about two hours before the detail becomes apparent (Figures C5d1 and C5d2).

Borehole	Location	Information			
ВН Р000	Channel Tunnel, Dover	Simplified log showing Folkestone–Dover stratigraphy in the Grey Chalk Subgroup and base of the White Chalk Subgroup			
BH C1 and BH P000	BH C1 East Kent groundwater investigations	Typical East Kent 16 inch electrical resistivity geophysical wireline log for comparison with core logs			
BH RC6661	North Downs, Kent, Channel Tunnel Rail Link North Downs Tunnel	Typical index properties for the Zig Zag, Holywell Nodular, New Pit and Lewes Nodular Chalk formations in the North Downs, Kent			
Pyecombe West	Pyecombe, Sussex	A log through the West Melbury Marly Chalk and Zig Zag Chalk formations, South Downs			
Offham B	Offham, near Lewes, Sussex	A log through the West Melbury Marly Chalk and Zig Zag Chalk formations, South Downs for comparison with core photographs			
Pyecombe East	Pyecombe, Sussex	A log through the West Melbury Marly Chalk and Zig Zag, Holywell Nodular and New Pit chalk formations, South Downs			
Thames Tunnel	East London	A log through the Lewes Nodular Chalk Formation typical of East London			
Thames Tunnel	East London	A log through the Seaford Chalk Formation typical of East London			
Margate Cliffs	East Kent	Log of a field section through the top Seaford Chalk Formation and the Margate Chalk Member			
BH FB104	Friars Bay, Newhaven Sussex	Log through topmost Seaford and basal Newhaven Chalk formations			
BH MTR 128	Saltdean dry valley, South Downs, Sussex coast	Log through weathered Newhaven Chalk Formation illustrating depth of weathering beneath a dry valley in the South Downs			
BH Dunbridge B	Log typical of part of the Culver Chalk Formation, Hampshire	Log through weathered Culver Chalk Formation illustrating depth of weathering close to a river valley in Hampshire			
BGS West Lulworth	West Lulworth, Dorset	Cored borehole Newhaven to Portsdown chalks; logged by R.N.Mortimore			
West Marden BH B	West Marden, South Downs, West Sussex	Log through weathered topmost Seaford and basal Newhaven Chalk formations for comparison with core photographs in CIRIA grade C chalk			
Core set 1 for Borehole 5.a (WP51R)	East London	Examples of CIRIA chalk grades A, B, C in rock core			
Core set 2 for Borehole 5.b (WP43R)	East London	Examples of CIRIA chalk grades A, B, C in rock core in moderately to heavily stained and Liesegang banded chalk			
Core set 3 for Borehole 5.c (WP46R)	East London	Examples of CIRIA chalk grades A, B, C in rock core in heavily stained and Liesegang banded chalk			
Core preparation	Offham and Pycombe cores, Sussex	West Melbury Marly Chalk Formation, Offham and Pyecombe showing differences in detail from different degrees of core cleaning			

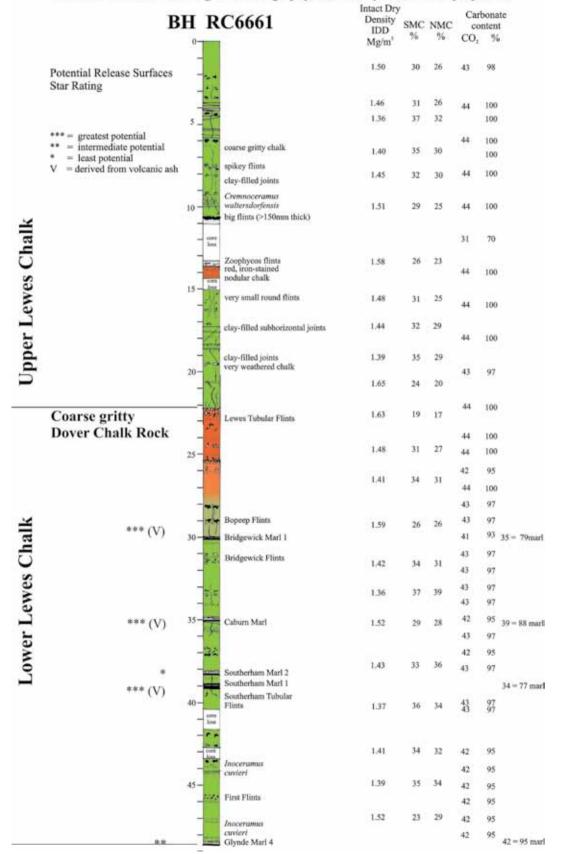
Table C1 Some characteristic	properties and §	geophysical profile	s of typical Chalk core logs
------------------------------	------------------	---------------------	------------------------------



**Figure C1** Simplified log of a Channel Tunnel borehole from Dover Harbour showing the typical lithologies and thicknesses of Chalk units present in East Kent.



**Figure C2** Channel Tunnel cored borehole from Dover harbour compared with a borehole geophysical log (electrical resistivity) from St Margaret's, east of Dover. This geophysical borehole log is typical of the North Downs Chalk of East Kent in the Chalk formations illustrated. See also Mortimore and Pomerol (1987). Published with permission of Southern Water.



Borehole RC6661 showing lithostratigraphy, calcimetry and index properties.

Figure C3a BH RC6661, top section, Lewes Nodular Chalk Formation.



Figure C3b BH RC6661, middle section, New Pit Chalk Formation

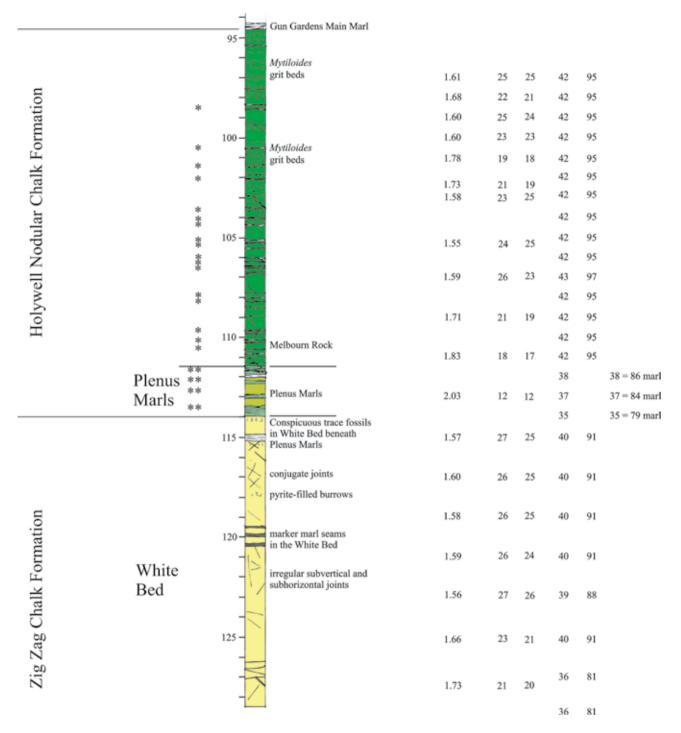



Figure C3c BH RC6661, lowest section including the top Zig Zag Chalk Formation, Plenus Marls and the Holywell Nodular Chalk Formation. Borehole RC6661 from Bluebell Hill, Kent. Published with permission of Union Railways Limited.



# Figure C4 Typical log in the West Melbury Marly Chalk Formation and basal Zig Zag Chalk Formation, South Downs, Sussex. Published with permission of Southern Water.

	ostratigraphical idence o		Lithostratigraphical description 0.00-1.20m lospection pit with 0.2m of byseli at two (efficiens log) Relary com finem 1.20m to 44.8 tm 1.20-2.20m puty chain' (stillers log) - 22-5-20m modum data troom		ass description		IA Chal Grades
	Recent skoe deposit/ valley fit with Recent snalls Potley fragments Palaeosol		sity CLAY with chark pellets 2.00-3.7 km pals sity LCAM with abundar shale 3.74-4.55m Fasen, plasta, sity CLAV Fragmented chark paid sity charky maths berg days and with charks fragments	4.);	Valley-fill and slope deposit soils TCR Y00% SCR 0% RGD 0%		N/A
	Degraded chalk	-36	Zig Zog grey chaik fragments in matrix of fines >32%		TCR 100% SCR US ROD UN		D.,.
		-	8.43-8.04m samples taken for tests		6.48-8.04m samples taken for lands	-	N/A
pars)	Completions trace female	11935	Green Mail High to very high density pele limitatione Lamitaded wart	If mod to heavily stained open >3mm joints	TCR 100% SCR 52% RGO 40%		C,
nation (	PERSONAL PROPERTY AND ADDRESS OF	0	Pale, high decardy while Investorie with compositions take focule Way high decardy take investorie Pale office, barrow motified marty linearizm	AFS+187xes e R most to heavily stained open +3mm points AFS-243mm	TCR 97% SCR 70% RQD 67%	10-	
Ik Forn	Antan Zosetvozo Bods Unesizes With non pyrte tace		Esta, high density lineatore Silary rolet Plastic mail Pastic mail Complication glastic clay	4 most to heavily stained open >3mm joints AFS=375mm	TCR 100% BCR 47% RQD 47%	-	C,
Zag Chalk Formation (pars	Transitional Beds		Pale Investore burrowed top 1228-1421 Bargies taken for tests		1279-14-21 Samples taken for teels	-	N/A
Zig 2	E 1	5-	tomopitumae generative pleate mart Pele, fuert tet tomopitatus ill' trocke Pale inant Damar mart	8 mod to heavily stained closed joints (4 subtur, 2 inclined) AFS>250mm	TOR 100% SCR 90% RQ0 35%	15—	
	Large Acambooensa Morabacia		Vey funi, fractured tel Alternating very high density Investories and plastic metho	Fractured hard Investore at top (closed, tight (conte)	TCH 100% SCH 100% HOD 100%	-	A <sub>2</sub>
	Large Conclustfurts		Para resoluted with Desphysical Bill (1999) Systema haved	17.21-18.71 8 mod to teenily stained local fracture zone inclined open-Circli (perta AFS=168ext)	TCR 100% SCR 48% RGD 43%	-	В3
	Litho-change		18.71-20.21 Bangles taken Krisses		18.71-20.21 Sarrylan taken for texts	-	N/A
	Orbattynchia & Concentityria Maad brachiopods Orbittyriotea & Concentityria & Hoteater	0 	Pate silve grey man Hand Innestone band Very high density Innestone & incoment Ofice grey turnow motiling	R mod to heavily stained closed (onts (5 subrz, 4 inclined) AFS=161teen	TCH 97% SCH 63% ROD 63%	-	В
	Grity, sily bet full of brachicpode	141	Hard white limestone bands. Olive grey day	5 med to heavily stained (losed tight joins (4 subtra, 1 indined) AFS-300mm	TCR 100% SCR 74% RQD 69%	-	A <sub>2</sub>
	and shalls		Complexious dark metting Ofive grey marky tal. Sity, restlant mark	Il mod to heavily stained closed sight joints (4 subtra, 4 indined) AFII=186mm	TOR 95% BCR 68% ROD 45%		A,
	2	5	24.85-26.35m Samples taken for tests		24.85 26.35m Tangitus taken for bats	25	N/A
	Complexious metting Complexious metting	-	Matted Innectorie Pale olivi, rectiled Very high decels, pale Innectore Matted alive maily lineetone	6 mod to heavily stained doawd junits (4 subtu, 2 inclined) AFS=250mm	TOH 100% SCR 73% RQD 67%	_	
	Bheil bed, pecters, acture & other The Tenuis Lst Inconcernid effects (Corport),	-	Complexities there therein the high density investorie fait of shells Complexical further multiling Very pails, view high density impattions	4 mod to fearly stained doed points (3 subirs, 5 success) AFS<375mm	TCH 99% BCH 100% 900 74%	-	A <sub>2</sub>
ion (pars)	Belevrite & mixed trachopods	0-111	Feb, Ital <sup>®</sup> Insulane Past-time many Dark day, getty hard many insurane	4 mod to Seavily staned closed points (3 subtrz, 1 inclined) AFS=375em	TCH 100% SCR 53% RQD 50%	30-	
Formation	thattipods	100	Press, studi lat. Press, studi gettaj lat	4 light to nod staced closet joints H subtu) AFS=TSDem	TCR 100% BCR 100% HQD 100%		A,
Chalk	Abundant Inconsinus crippsi Denglisaus Denshiter taxes 3		Paie ally teat Conspicuous buttoe mettling Conspicuous paie, gritty tel Carageousus buttoe motiling	6 light to mod alarned closed prims (4 subtur 2 inclined) AFS+233eem	TCR SVILSCR 75% ROD 80%	35-	A <sub>2</sub>
/ Marty		244 C	Pale high density treastone Comprozes the coloured bed with burner profiling	2 light to mod stained stored joints (4 subhr 2 inclined) AF8+675mm	TCR 80% SCR 100% RQD 82%	-	A,
Melbury	Compliants Oversides & Zophysics Yanas	102	Yary Nigh danady gray invasiona	6 light to mod staleed closed joints (4 subhz 2 inclined) AFE-233evn	TOR 90% SCR 72% HOD 85%		$A_2$
West A	Mart Kat of shafes time pyrite readates		Pas, nutbel investore for such padrone way deals it to best out of the task task. Task, wether investore with Disputches and	14 mod to heavy stained eleventeed joins Tecture side AFS=108mm (FAULT)	TOR 10% 5GR 22% RQD 10%	-	В
	Abandient incomences alrefits	980	Security of parameters and consistent and Security of parameters for a security analy	5 light to read stained closed joints APD-350mm	TCR 100% SCR 91% RCD 91%	-	A2
	Complications sponge bed	Complicative appropriate and the state of th		4 light to mod shared closed	TTE HOL OF HER DOLLARS	2	٨
	Compliance sponge bed 2 x compliance sponge beds		Pole gray, further motified lineations Gray tably lineations	subtu joints AFS<750mm	TOR 100% SCR 100% RGD 100%	-	Α,
	The Bank Aburdent Processmus cryptil	5	Pale gray tradition and loaning both Buttoe-stuffed, dock to pale gray half beneficine	7 light to med staired closell joints (4 subtrz 3 inclined) A/15=204ecm	TOR 100% BCR 87% R00 77%	45-	
	The Rib Aburdant shefts	Creater of		4 light to nod stanet down pints (1 subtz 3 issined) AFD=375mm	TOR 100% SCR 67% ROD 77%	-	A <sub>2</sub>
			Earlie gift bel		TCR 81% SCR 100% RDD 100%		A,

#### Offham Borehole B

**Figure C5** Offham B Borehole, Sussex, illustrates a typical log for the West Melbury Marly Chalk Formation and Zig Zag Chalk Formation. Published with permission of Southern Water.

	ostratigraphica ridence		Lithostratigraphic description	al Rock n	ass description	CIRIA C
T	1 THE GROWING AND DOGUM		1464 She hard dog mynifics pi 1864 april d'ober yn ei 1964 Chine, pic	Description in the second second	Induced and Associate	- D.
E		: 17			Mark speed and dependently and a	
	Testing Developer 1		10 Chevrolitati Ini Amani	11.0 (1996) - W ager (1996) and all the set of ager (1996) and all the set of a set of the set of agers of a prove (1996) and (1996) and (1996)	100.001, 834.01, 932-01	
		1 -	Contractor	and the part and		1- N/A
		·		And the back of products		8
			S-Robbinson designing the	Label for broke or pro- mination and pro- topological pro- sector and pro- pro-	THE REPORT OF A DESIGNATION OF	-
	1 million dates into heart	5	Water and some last	and the second second second	TOPANE NO TRADUCTS	- C
		100		Plane Ladred Attack	THE PERSON NEW YORK	-
1		1		and the second second second	THE PERSON NEW YORK, THE	
Pil Chuk Farmation		10-lini	2.25 Children spragters added for generalization intelling			
14		240	A Marcal and all main set in Name	11.00 SC Conference date specification (sets (sets)	THE PARTY NAMES IN CO.	
8			Name and a second secon	TABLE IN COLUMN TWO IS NOT	termina have	_ C <sub>34</sub>
1				Table 10 and an end of the second state		
Move	1			and the second second second	incise and an and so	
L	100000	- 22	Printing	And Concerning (197) and (1970)	For any lot on the set.	_ C,
F	Sold Institute Man State	-	April Statistics (197 Statistics (197))	And Annual Concession of the Party of the Pa	TOK 1005 204 -1016 Rule -1010	_
E	terior and later	COV.	Contractions Contractions and the second second Contraction of the second second Contraction of the second second	and the second second		
		-	10,02,00 mm	40.5 Million construction of the state of th	For here also also decides	- A,
		-	Profession Relationships Relations	(1.05.7) Yes Josef Linkson provided probability on and Westman.	100003030000000000	39-
		-	Aller Time A warning		-	_
		100	al an at the samples are he			N/A
		- 0.041				- 1997
100	Number MyNess and an University		Maria desirati ya maria dati Maria desirat dati Maria dalama dati	14 15 16 16 16 16 16 16 16 16 16 16 16 16 16	100,000,000,000,000,000	
Cruit Formation	Advantant No. Process and		Applementation bet	arts all all and		- A,
o Club Farmu		22		All All 27 March 2000 and 2000	100.001.003.001.002.005	S
		and a	Performants	Of the Real Property lies and the second sec	101.007.014.007.002.005	-
I Nodular	Amountain Amountain	175		State Printers		-
No	Anadics Spheres and Justicipation and	-	Comments when per-	and the second s	100100-008-008-008	ю. A,
Panhould P	Imm), that you do not	1.2	End and the local	811 m	Biruck Weter 21,08	-
1		Turk		and the second s		-
		0000	production in the log			N/A
	flarit.	and a	Charles and	and the second second	Conversion and search and	- A,
1	1		Construction of the local division of the lo	No. 10 Key Concession and the second		10-
	March 1	1				-
	trace in the second sec	- 10	Bar Animari Manati Datati ani pite - tak Rimenti Mit Anim	ing states.		
	Rect		Contract that Advent Marketon Rank	To the latt the up and an encounter theory and a second se	And the second s	
E				in the state of the second second state of the		-
	a fear		STATISTICS.	And a second sec	100.000	Α,
	Plenus	-	122-226-127			<u>e</u>
	*		Parate Inc. or rest Table	Lawrence in concernments		
Ľ		-13	Sud part with reducturing program (station)	1. Contraction of the second s	NUMBER OF STREET, AND STR. Strain Willing Souther Localization (	-
		4	Things close a law	And Address of the Ad	COR HERE, SURA (175, MOD (276), modeling 11 house family sectors	-
		100		Woher at Allen	pant.	-
		Tee		A CONTRACTOR OF THE		- N/A
	4.00	-	BREAT	COLUMN TRANSPORT		-
Ľ			Parama anti-	The second secon	100 million and an and an	- <u>A</u> ,
	1-1-1-1		200000000000000000000000000000000000000	at the second se	A SPACED BY LEAST OF A	
1		1	Transie Contractor			
1		4	Los rout presidents	Distant States	1210332-04205	8,
Zin Zan Chalk Emmission		- F	a a substant man (income and )			G 1127
100			Partician			8-
Zan	1	1		-	<u> </u>	-
1	Title because about		Section in the proved disation they provide interview	A CONTRACTOR OF A	NAMES OF BRIDE	- A,
	Skills water interest	-	Common process?	and and		-
doutions woon fair		The	Third State Concerning States Inter-			- N/A
	[	-	Same Square (in some line	÷i		
	Concession in which the		4114-81 (Benerative real)			-
5	12012	-	100000			-
	SI. Non-analys	27	April and a local	Westman and the second	- Non-sector and and and	_ A,
5				The state	10,001,004,015,002,001	<u>ੁੱ</u> "
		-	the second pt.			
Ŀ	10 C	E	the land on the local set			
	Insultant Beth	-		of the local days and		-
E	amat		And some off of Association and A	Party in the sector	100.005.004.015.002.002	-
	distant in the second		Statuted .	and a second second	<u> </u>	m- A,
F	E.	-	Dischart and an and and and and and an	Carlot Colors, and	100103-005-005-022-005	-
		-0	Storper An Advantage	a present		-
	Contraction of	10	000 010 (m. no)			1
	Company Division	14	and along the			÷
2			Debutin per-tan- tan Maria de ante-		Construction of the local sector	- Aj
10.0		1	An Dispite and	And Distance and the local distance of the l	10105-0315-0215-	+
	1	-	That descenden that			-
1						
West Mellowy Marky		- Mark	100 mm			÷

Figure C6 Log typical of the transition through the West Melbury Marly Chalk Formation to the complete Zig Zag Formation, complete Holywell Nodular Chalk Formation and basal New Pit Chalk Formation in the South Downs, Sussex. Published with permission of Southern Water.

# Thames Tunnel Borehole (cont.) Lewes Nodular Chalk

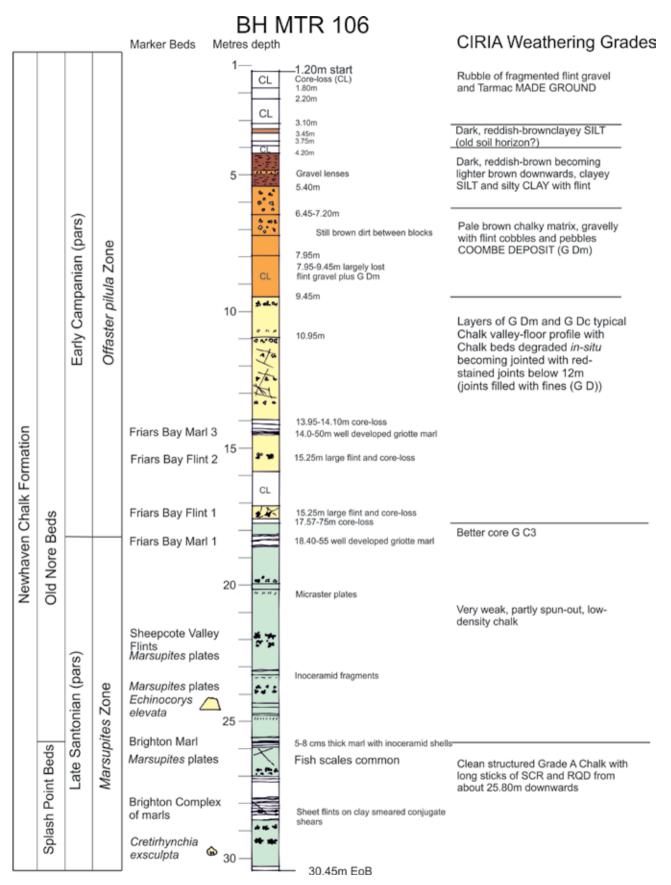
Shoreham !	Marl 2	-	- and the	47.95-48.00 m well developed grey marl (gmz)		
Shoreham Tubular Flints		5×2-85	48.25-42 m black nodular sponge bed 48.35 m tubular flints 48.85-92 m tubular flints 48.95-49.08 m black sponge nodular bed and medium to large flints some hubular			
Shoreham !	Marl 1	50-		49.86-89 m well developed grey marl (thick plastic) down to 49.91 with 50.00-12 m hard black nodular sponse bed	wisp	
				50.15-23 m carious sponge flints 50.38-43 m medium half core flints		
			222	50.87-95 and 51.00 m small and medium flinds. 51.10-20 m scattered small flinds in rough nodular chalk 51.23-55 m large, spiky Zloptiycon flinds in rough nodular chalk		
				51.25-35 m large, apply Zoophycos futures in rough nodulir cealth 51.240-49 m granetic Zoophycos child and 51.50-54 m fragmented Zoophycos flints 51.83-52.30 m broady streaky grey marl zone with Zoophycos	S	
		_	1	51.53-52.50 in broady streaky grey mari zone with Zoophycos 52.07 m small flints 57.35-40 m medium Zoonbycos flints	chall	
		Zoon have a strengther	444	52.07 m small flitts 52.35-40 m modium Zoophycos flitts 52.35-40 m modium Zoophycos flitts 52.35-40 m AZT Fragmented biodular bed (hints of green glauconite in core-toss)	rey	
		Zoophycos streaks - Zoophycos streaks	***	52,85-95 and 53,22-30 m fragmented medium, spiky Zoophycos flints Wispy grey Zoophycos streaks	Coarse grey chalks	
				Wispy grey Zoophycos streaks 53.81-88 m fragmented medium, spiky Zoophycos flints 54.00-15 m strongly developed blue-black very hard nodular bed with stylolytes	Con	
3		Zoophycos streaks	12.3	54.60-63 m small Zoophycos flints		
5		55- Zoophycos streaks		55.08-15 m fragmented thick cortex carious Zoophycos flints 55.25-45 m AZCL		
	Beachy Head Zoophycos Beds	267- <u>-</u>	the main	55.85-88, 55.96-56.02 m fragmented thick curtex carious Zoophycos flints		
	os E	Zoophycos streaks	2.00			
	iye	-	5.5	56.94-57.05 m AZCL 37.05-17 m fragmented thick cortex carious large three quarter core. Zoophycos flints 57.23-28 and 37.43-50 m fragmented thick cortEx carious medium fluits		
4	lq		***	57.62-74 m thin, streaky grey marl (gmz)		
	Zo	-	教士	57.95-58.05 m large thick cortex flint 58.10-15 m medium thick cortex flint		
5	pag	Zoophycos streaks	1000			
1	H	Zoophycos streaks				
2	chy	60 -	1.22	59.62-68 and 59.80-84 m fragmented small thick cortex flint 59.84-60.05 m blue/black sponge nodular bed with cone-in-cone shears		
3	ea	Zaanhunan stranke	Res.	60,30-40 m thin gray maris (gmz) 60,14-18 m 40,30-45 m carbous medium flints 60,73-80 m carbous small Zoophycos flints 6838-85 m carbous medium to large zoophycos flints		
5	-	Zoophycos streaks		60.85-95 m carrois medium to large Zoophycos flints 61.05-20 m very large almost full-core flims 61.32-35 m small full-core flims		
-			~+	61.32-35 m småll full-core flints 61.60-66 m spiky medium flints Coarse gritty nodular ch	alks	
3		-	22.	61.90-62.56 m fragmented small and medium flints		
5				Thin wispy grey marl 67.95 m small flints		
		Zoophycos streaks		62.95 m small films 62.98-63,10 m streaky grey marf (gmz)		
			7 70	63,70-75 m fragmented small and medium flints	ich i	
		Zoophycos streaks	-4-1	63.70-75 m fragmented small and medium flints 64.45 m fragmented small flints 64.45-65 m AZC1 fragmented modular chalk core with stylolytes 65.05 m thin grey gnu 65.45 m sheet flint 65.63-70 m fragmented medium to large flints 65.97-66.03 m fragmented medium flints 66.10-12 m fragmented small flints fourth exclusion fragmented small flints	50 X	
		65-		64.45-65 m AZC1. fragmented nodular chalk core with stylolytes	h da	
		Zoophycos streaks	14-5-5	65.45 m sheet flint 65.63-70 m fragmented medium to large flints	r chalks with dark grey	
				65.97-66.03 m fragmented medium flints 66.10-12 m fragmented small flints	halk	
			1111		inr o	
		-	14 / Jub /	67.00-10 and 67.20 m fragmented small finits and pseudoflints in coarse rough chalk	nodular	
Navigation	Hardgrounds		and a second	Hard black, nodular sponge bed with cone-in-cone structures 67.90-68.15 m very hard coarse blue-grey nodular bed with cone-in-cone structu		
and marls			THE REAL PROPERTY AND INCOMENTS	68:20-60 m very hard coarse blue-grey notatar bed with cone-in-cone structures with gmzs at base	5	
Cuilfail		Zoophycos streaks		68.70 m grey Zoophycos streaks 68.85-95 m imme and intractast hed		
Zoophycos		Zoophycos streaks		69.00-10 m very hard tough black, nodular sponge bed with cone-in-cone structures 69.25-30 m medium flints	2	
Beds		Zoophycos streaks 70-	1-2-4	69.65-68 small Zoophycos flints 69.94-97 small Zoophycos flints	cha	
			1	70.15-25 m black pyritic nodular bed in smooth chalk	trity	
		-	and	70.92 m small Zoophycos flints 71.12-22 m black sponge nodular bed in smooth chalks Thin wispy grey mail	medium density chalks	
			-1-19	71,70-84 m thin grey marl gmz plus small flints and nodular chalk	redin	
		72.10 m echinoid	man	72.18.25 m thin grey marl gmz plus good blue nodular sponge bed	5 E	
		73.20 m echinoid —	2.04.20	72 70-74 m flint 72 72-98 m strongly developed grey prz marł 73 00 15 m strongly developed hodular bardground with stylolytes 73 25 m flinta na zdródniuła jedą plau stylolytes		
		74.30-50 m	5-70	73.52-58 m medium flint and slickensided shear 73.52-58 m medium flint and slickensided shear 73.84-92 and 73.92-74.00 m medium to karse flint and small flints in dark urey burrows		
		conspicuous	hit the	73.52-58 m medium film and slickensoled shear 73.84-92 and 73.92-74.00 m medium to large flint and small flints in dark grey burrows 74.17-19 m thin grey gins and rodate bed 74.38-55 m conspictuous Chondites bed		
		Chondrites bed 75-	CT PROFE	74.56-61 m nodule bed and stylolytes gmz = griotte marl zones		

**Figure C7a** Typical core log through the Lewes Nodular Chalk Formation below the Palaeogene in East London. From Mortimore *et al.* (2011), published with permission of Thames Water.

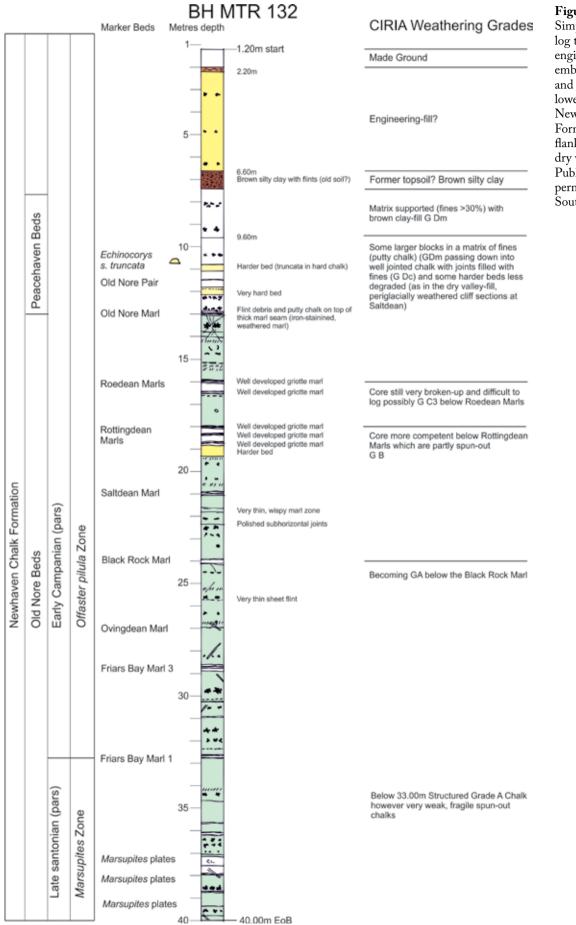
# **Thames Tunnel Borehole Seaford Chalk**

	Cal Dalassa		11-	11.35-54 m Basal Thanet Bull Head Flint bed
	Sub-Palaeogene erosion su			<ul> <li>11.45 m burrowed contact surface 11.62-68 m thick cortex medium spiky flints 11.95-1250 m AZCL</li> <li>12.50-65 and 13.10-15 m fragmented thick cortex small and medium neurofulits</li> </ul>
		13.65, 13.80 and 14.00-20 m abundant Platyceramus shell fragments 14.58-60 m echinoid bed (Conulus)	-	14.15-19 m small, thick cortex flints with inoceramids
		14.80-87 m abundant Platyceranus shell fragments	15	15.05 m small, round flint 15.55 m black sponge bed
		16.66 m Gibbythyris ellipsoidalis 17.50 m Orbirhynchia pisiformis		16.97-17.00 m 30 mm thick sheet flint
Beds			]	2 <sup>10</sup>
Brow		20.70-75 m black sponges and	20	<ul> <li>19.62-67 m carious thick cortex medium flints</li> <li>20.50-65 m fragmented thick cortex spiky large flints</li> </ul>
		Micraster shell fragments 21.35 m Gibbythyris ellipsoidalis	-	<ul> <li>20.70-75 m fragmented carious thick cortex fints and black sponges</li> <li>21.61-75 m fragmented thick cortex very large flint</li> </ul>
Haven	Bedwell's Columnar Flint			22.10-45 m AZCL 32.45-75 m Sample CL 21 22.75-93 m Very large full-core ffint with Gibbythyris
		24.10 m abundant pink Cladoceramus shell fragm	cents in	24.02-09 m carious thick cortex medium flints 24.46-52 m small pseudoflints
	Michel Dean Flint/base	25.17, 25.45-50 and 25.80-84 m abundant Cladoceranus? shell fragments 26.15 m abundant Cladoceranus? shell fragments	25-12	Conspicuous trace fossils 25.78-82 m carious thick cortex flints
	Haven Brow Beds	ne okan bin kara da kara kara kara kara kara kara k		<ul> <li>26.65-80 m carious thick cortex small and medium pseudoflints</li> </ul>
Beds			30	
re B			-	31.31-39 m solid, large full-core flint
Cuckmere			- 44	<ul> <li>33.15-23 m fragmented very grey, thick cortex small flints with black snonae had beneath</li> </ul>
C		34.45-55 and 35.20-40 m abundant Platyceramus		N ALTER AL EN AL
		shell fragments 35.40 m abundant <i>Volviceranus</i> shell fragments 35.95-36.10, 36.40 and 36.75 m abundant	35- -	35.10-15, 35.25-28, 35.40-45 m small flints and abundant incceramid shell fragments 35.90 m fhin wispy marl 36.06-17 m thin wispy Zoophycos marls and blue sponge bed
	Seven Sisters Flint Band	Platyceramus shell fragments 37.30-35 and 37.40-45 m abundant Platycerumus shell fragments	532	36.50-57 and 36.65-68 m spiky thick cortex very grey with inoceramid shells
		37.45-50 m abundant Volviceramus shell fragmen 38.30-40 m abundant Platyceramus shell fragmen	ts erro	38.05-15 m well developed black sponge bed
		39.30 and 39.89 m abundant Platyceramus shell fragments		38.95, 39.00-06, 39.20 and 39.26 m small spiky finger flints 39.92-97 m well developed grey marl gmz with abundant shells
Tout Beds	Belle Tout Marl 3 (topmost Belle Tout Marl)	40.97 m abundant Platyceramax shell fragments	40-20	40.02-05, 40.20, 40.27, 40.58-60, 40.68 m thin wispy grey marls (gmzs); 40.70-72 m thicker wispy grey marls
out I		47.85 m abundant Platorenamus shell framments		42.05-20 m thin wispy grey marls forming broad gmz 42.38 m thin wispy grey marls (gmz); 42.40 m fragmented small flint
		42.85 m abundant <i>Platyceramus</i> shell fragments 43.00 m abundant <i>Platyceramus</i> shell fragments	1000	42.87 m thin wispy grey marl 43.27-40 m well developed thin wispy grey marl (gmz) 43.84 m thin wispy grey marl 44.09-12 m small to medium film
Belle	2 March 1	44.75 m intraclast bed	45-	44.56.44.70 m thin why prey surfaces 44.85-95 m very large full-core flint 45.38-22 m very thick cenex medium full-core flint 45.65-68 m well developed thin grey marl
		46.50 m special sponges		45.20 and 45.25 m wings thin arey math 46.60-72 m fragmented very large flint
	Shoreham Marl 2	gmz = griotte marl zone	and a state	47.05-12 m black groups nodular bed 47.05-66 m medium this cortex half for solid films 47.05-66 m medium this cortex half core solid films 47.95-48.00 m well developed grey mart (gmz)
<b>.</b>	<b>re C7b</b> Typical core log through		-	

**Figure C7b** Typical core log through the Seaford Chalk Formation below the Palaeogene in East London. From Mortimore *et al.* (2011), published with permission of Thames Water.

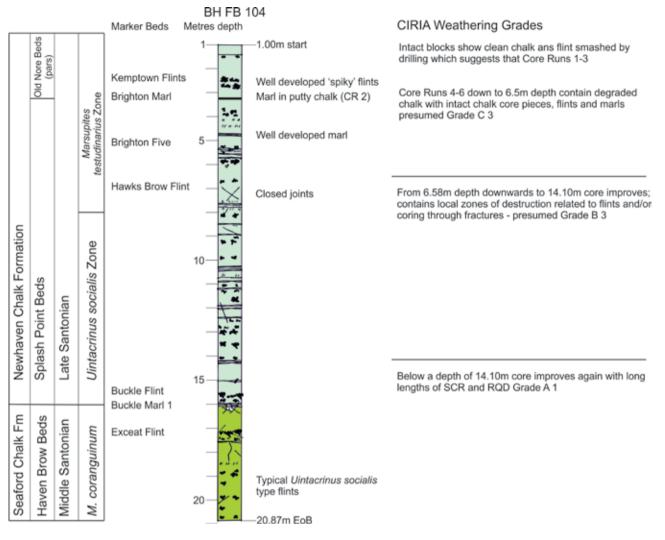


**Figure C8** Core log through the floor of a Chalk dry valley and into the lower part of the Newhaven Chalk Formation. Published with permission of Southern Water.

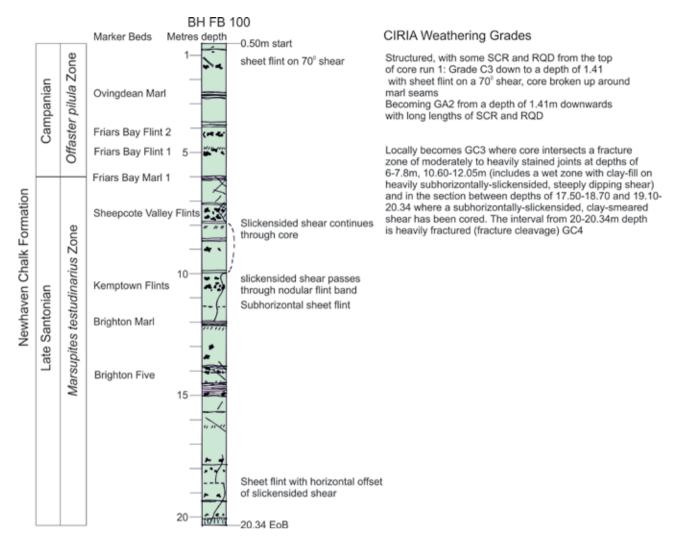


#### Figure C9

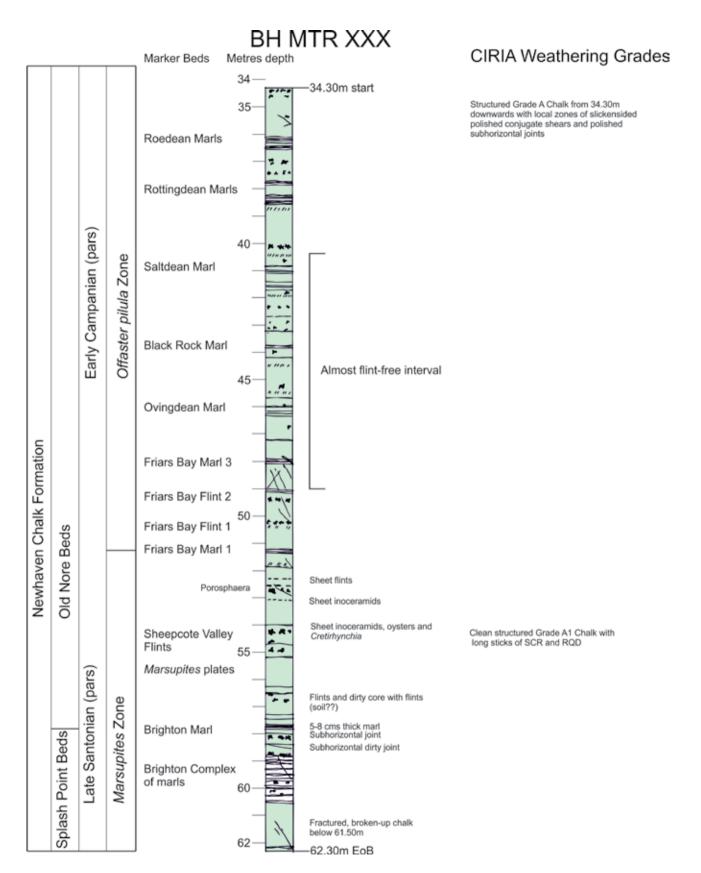
Simplified core log through an engineered chalk embankment and into the lower part of the Newhaven Chalk Formation on the flanks of Saltdean dry valley, Sussex. Published with permission of Southern Water.




**Figure C10** Simplified core log typical of the basal Newhaven Chalk Formation and top Seaford Chalk Formation, Sussex coast. Published with permission of Southern Water.




**Figure C11** Simplified core log in the lower part of the Newhaven Chalk Formation with weathered chalk horizons associated with fracturing. Published with permission of Southern Water.



**Figure C12** Simplified core log in the lower part of the Newhaven Chalk Formation in clean. CIRIA grade A chalk. Published with permission of Southern Water.

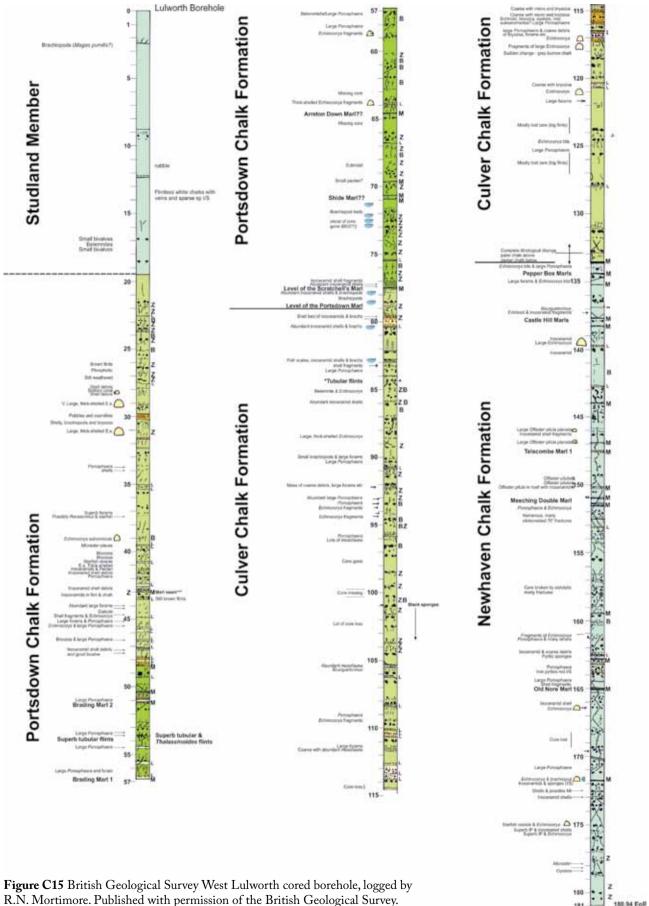


**Figure C13** Simplified core log in the lower part of the Newhaven Chalk Formation through valley floor weathered CIRIA grade Dm to Dc chalk and then into structured CIRIA grades C to A. Published with permission of Southern Water.



#### Dunbridge Borehole B

**Figure C14** Simplified core log typical of part of the Culver Chalk Formation, Dunbridge B Borehole, Hampshire grading downwards from CIRIA grade D through grade C to B. Published with permission of Southern Water.



R.N. Mortimore. Published with permission of the British Geological Survey.

180.94 EoE

181





Figure C16 West Marden Borehole, West Sussex core log to compare with core photos in Figures C17 and C18. Published with permission of Southern Water.




**Figure C17** West Marden Borehole, West Sussex illustrating core recovery in beds subjected to Quaternary cold-period freeze-thaw in beds of different density. (A1, A2, A3, A4) close ups of core A; and (B1, B2) closeups of core B. Higher density beds retain their blockiness and lower density beds are more fragmented. Chalk is more structured CIRIA grade B in core run C. Compare this core with the core log of Figure C16 and the field section at Saltdean.



Moderately stained and polished sub-horizontal joint (open < 3mm) CIRIA grade B and orange-stained chalk **Figure C18** Details from the West Marden Borehole chalk cores illustrating structured weathered chalk CIRIA grades C to B.


Moderately to heavily stained and clay-filled joints (open > 3mm) CIRIA grade C and orange-stained softened chalk

Moderately to heavily stained and clay-filled joints (open > 3mm) CIRIA grade C and orange-stained and softened chalk




#### Figure C19

Fragmented chalk core from destructured CIRIA grade D chalk from beneath Quaternary clay-with-flints.




**Figure C5a1** Relatively unweathered chalk at the contact between the Chalk and Thanet Sand. Core loss and drilling-induced fractures make definitive grading not possible. Based on the light orange staining on the joints and within the chalk, this is assumed to be CIRIA grade B at worst.




**Figure C5a2** Close-up of relatively unweathered chalk at the contact between the Chalk and Thanet Sands (CIRIA grade B) and core destructured by drilling. Light orange staining on joints and internally in the Chalk.




**Figure C5a3** Relatively unweathered chalk at the contact between the Chalk and Thanet Sands (CIRIA grade B) and core destructured by drilling. Light orange staining on joints and internally in the Chalk.



**Figure C5a4** Relatively unweathered chalk at the contact between the Chalk and Thanet Sands (CIRIA grade B) and core destructured by drilling. Light orange staining on joints and internally in the Chalk.




**Figure C5a5** Relatively unweathered chalk at the contact between the Chalk and Thanet Sands (CIRIA grade B) and core destructured by drilling. There is light orange staining on joints and internally in the Chalk core.



**[Left] Figure C5a6** Relatively unweathered chalk (CIRIA grade B) and core destructured by drilling. Light orange staining on joints and internally in the Chalk.

**[Below] Figure C5a7** Relatively unweathered chalk, light orange staining on joints and internally in the Chalk (CIRIA grade B), becoming dirt-filled open joints (CIRIA grade C), core destructured by drilling.

[Bottom of page] Figure C5a8 Close-up of Figure 5a7. Dirt-filled 'open' joints, CIRIA grade C.








Figure C5a9 Dirt-filled 'open' joints, CIRIA grade C.



Figure C5a10 Moderately stained 'slightly open' joints, CIRIA grade B chalk.




Figure C5a11 Moderately stained 'slightly open' joints, CIRIA grade B and dirt-filled open joints grade C chalk.



**Figure C5a12** Moderately stained 'slightly open' joints, CIRIA grade B, and dirt-filled open joints, grade C. Liesegang banding internally in the chalk is parallel to a fracture (indicating groundwater movement).



Figure C5a13 Continuously solid core (mostly drilling-induced fractures) with large flints and clean, closed joints, CIRIA grade A.





Figure C5a14 Continuously solid core (mostly drilling-induced fractures) with large flints and clean to lightly orange-stained closed joints, CIRIA grade A.



**Figure C5a15** Continuously solid core (mostly drilling-induced fractures) with large flints and clean closed joints, CIRIA grade A.




Figure C5a16 Continuously solid core (mostly drilling-induced fractures) with large flints and clean closed joints, CIRIA grade A.



Figure C5a17 Continuously solid core (mostly drilling-induced fractures) with large flints and clean closed joints, CIRIA grade A with abundant light grey trace fossils (burrow-mottled chalk).



BH WP51R

Figure C5a18 Borehole 5a log (East London), illustrating change of CIRIA grade with depth for the borehole cores illustrated in preceding figures.



Figure C5b1 Fractures in first 2 m below Thanet contact are open >3 mm, stained and filled, hence CIRIA grade C.




Figure C5b2 Fractures in first 2 m below Thanet contact are open >3 mm, stained and filled, hence CIRIA grade C.



**Figure C5b3** Fractures in first 2 m below Thanet contact are open >3 mm, stained and filled, hence CIRIA grade C.



Figure C5b4 Next box fractures are open <3 mm, moderately stained, hence CIRIA grade B.




**Figure C5b5** WP43R: next box fractures are closed to open <3 mm, clean or lightly stained, hence CIRIA grade A/B.

Fracturing and CIRIA grade	15.68 m and 15.69-94 m heavily orange iron-stained subhorizontal and subvertical B 16.00-65 m x 2 heavily iron-stained (partly filled) continuous subvertical joints B 16.20 and 16.35 m heavily iron-stained subhorizontal B	Orange-stained weathered chalk to 17.50 m 17.40 m inclined 80° joint 17.55 and 17.59 m moderately iron-stained subhorizontal B From 17.50 m down good core SCR/ROD 18.20 m moderately iron-stained subhorizontal B	18.40-19.35 m heavily iron-stained subvertical B 19.35-45 m inclined joint and chalk stained internally		20.88 m moderately iron-stained subhorizontal B 21.40-60 and to 21.75 m moderately iron-stained subvertical and subhorizontal at 21.60 B 21.85 m closed subhorizontal A 22.40-23.10 m moderately stained long, continuous subvertical B	22.80 m moderately iron-stained subhorizontal B 23.30 m moderately iron-stained subhorizontal B 23.82. 23.95, 24.08 m moderately iron-stained subhorizontals B	25.50-75 m clean, closed subvertical joint A 25.75 m heavily iron-stained subhorizontal B	27.37-60 m clean, closed subvertical joint A
CROSSRAIL Package 20/21 BH WP43R	<ol> <li>14.95 m start of Box 6</li> <li>15.12-60 m AZCL (15.60-65 basal Thanet bed mostly lost)</li> <li>15.65 m contact surface</li> <li>15.94-16.08 m iron-stained fragmented medium flirts</li> </ol>	16.65-87 and 16.02-03 m small finits 17.36 m sponge nodular bed 17.65-68 and 17.77-82 m small thick cortex finit	16.802-90 m small to medium thick cortex fint	19.69-92 m sample taken CS11 20.25-35 m smal to medium thick cortex film	20.75-80 m find fragments 21.000-10 m small firsts interstanted sponge bod 21.22-35 m fragmented medium flints 21.60 m medium flints	23.60-66 m medium flints	24.60-25.15 m AZCL 25.30 m small flints 25.40 m ton-stated sponge bed 25.90-95 m small to medium flints	26.10-27.10 m NCR 
	Palaeogene Thanet Sands Formation		18.90-19.00 m abundant inoceramid shell fragments	20.60-20 m abundant inoceramid shell fragments 20 -		Jrow Bed		Bedwell's Columnar 28 –

Figure C5b6 Graphical log for core set 2.



Figure C5c1 Box 2, heavily stained chalk and core loss. Despite the poor core recovery, a 'blocky' structure is retained and, combined with the staining, suggests CIRIA grade C.



**Figure C5c2** Close-up of box 2, heavily stained and Liesegang banded chalk. Core fragmentation makes it impossible to provide accurate thicknesses or provide a fracture log. Despite the degree of core fragmentation, the presence of 'blocky' chalk with stained joints suggests weathered CIRIA grade C.



Figure C5c3 Box 3, heavily stained chalk with drilling-induced fractures and fragmentation and some solid core indicating structured chalk, CIRIA grade B.



**Figure C5c4** Close-up of box 3, heavily stained and banded chalk and vertical joint and some solid core with a closed vertical joint, CIRIA grade B, locally A.



**Figure C5c5** Box 4, heavily stained and Liesegang banded chalk and disintegrated core where flints are present. Some solid core with stained fractures, CIRIA grade B, locally C.



Figure C5c6 One core run with completely fragmented chalk with flints and heavily stained chalk (CIRIA grade B). Below 22.30 m depth the core runs comprise clean chalk with large flints and mostly drilling-induced fractures (CIRIA grade A).



Figure C5c7 Box 6, 1.50 m of core loss and very large flints.



Figure C5c8 Box 7, very large flints in CIRIA grade A chalk. Core fragmentation due to drilling through flints.


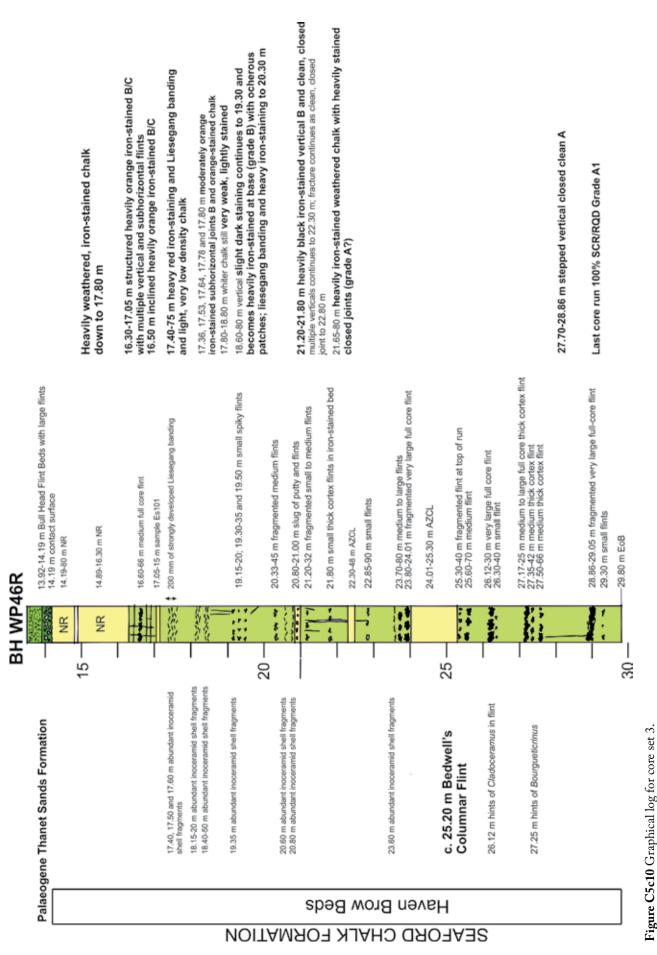


Figure C5c9 Box 8, very large flints in CIRIA grade A chalk.



40



**Figure C5d1** West Melbury Marly Chalk Formation core from Offham B borehole, Lewes, Sussex illustrating the enhancement of lithological detail as the core is scraped clean, washed with a squeezy bottle and allowed to dry.




Figure C5d2 Shears, joints and calcite-filled cracks in the West Melbury Marly Chalk Formation, Offham B borehole, Lewes Sussex.


## Appendix D

## CABLE PERCUSSION DRILLING: LOGGING U100 CHALK SAMPLES


For many onshore site investigations for housing and industrial developments, where only shallow foundations are required, the cheapest and quickest methods of ground investigation are deployed. These include trial pits and cable percussion drilling to obtain U100 tube samples (Figure D1). These U100 tube samples (100 mm in diameter and 500 mm long) are sometimes mistakenly called 'undisturbed'. In CIRIA grade D or grade C4/5 chalks where fractures are very closely spaced (Appendix A), recovery inside the 100 mm diameter tube can be sufficient to recognise the grade and describe the material and its structure. In more structured CIRIA grades C to A chalk with more widely spaced fractures, the effect of hammering the tube and its front-end cutting shoe through blocks of chalk, particularly where flints are present, yields highly disturbed samples (Figure D2).

A continuous core is rarely obtained using this cable percussion method. The U100 tube samples are usually interspersed with standard penetration tests (SPTs). The SPTs also disturb the chalk (Mortimore, Reading and Smith, 1990). The degree of interpretation required to arrive at a CIRIA grade or to determine structure makes this method of drilling and sampling inadequate for major construction projects such as tunnels. For other projects, such as water chemistry sampling, the method has been deemed adequate. However, even in these circumstances, if a geological model of a site is also required based around stratigraphy, lithology, geological structure and weathered profile, then rotary core is also required.

The examples of two core logs constructed from U100 tubes (Figures D3 and D4) show that it is possible, with specialist knowledge, to arrive at a broad stratigraphic interpretation and weathered profile. Using such specialist knowledge, several boreholes across a site have been correlated to illustrate the stratigraphy of the Chalk (Figure D5). The weathered ground profile determined from U100-interpreted CIRIA chalk grades has also been constructed (Figure D6). Such correlations are less certain than those determined from fully cored boreholes obtained by rotary coring methods.



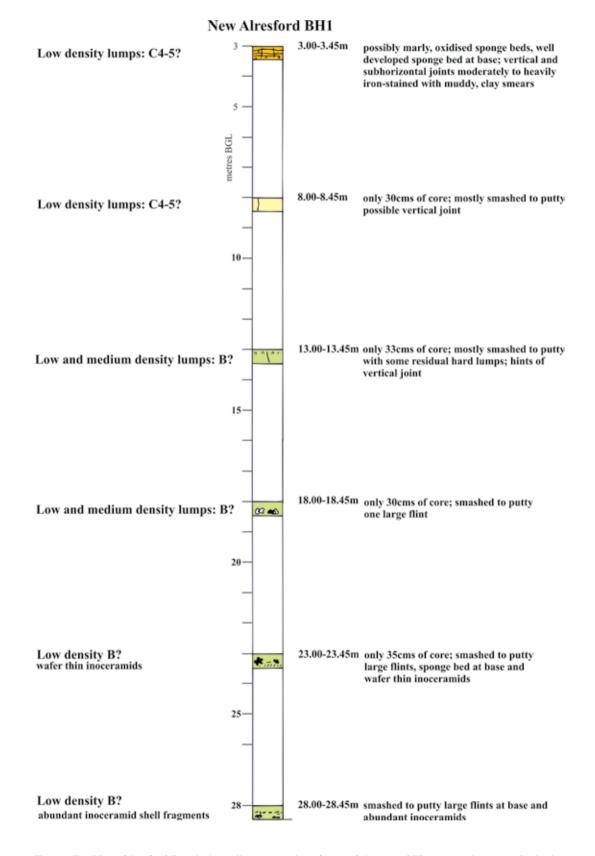
**Figure D1** (A) Percussion drilling yields white chalk slurry (a bucket of water is often tipped into the borehole to ease progress). (B) The cutting shoe is unscrewed and the U100 tube released. This is then wax-sealed at either end and capped. (C) The U100 tube is unpacked in the laboratory and the seals to the caps checked. (D) The chalk core contained in the U100 tube is extracted. (E) Sometimes the base chalk sticks to the extruder; this should also be recorded and logged as it can contain vital evidence of structure and lithology. (F) The extruded chalk sample should be wrapped in a plastic bag to retain moisture. (G) The bag should be labelled clearly. (H) The bag should be cut open and the sample photographed before splitting, core and logging and subsampling.



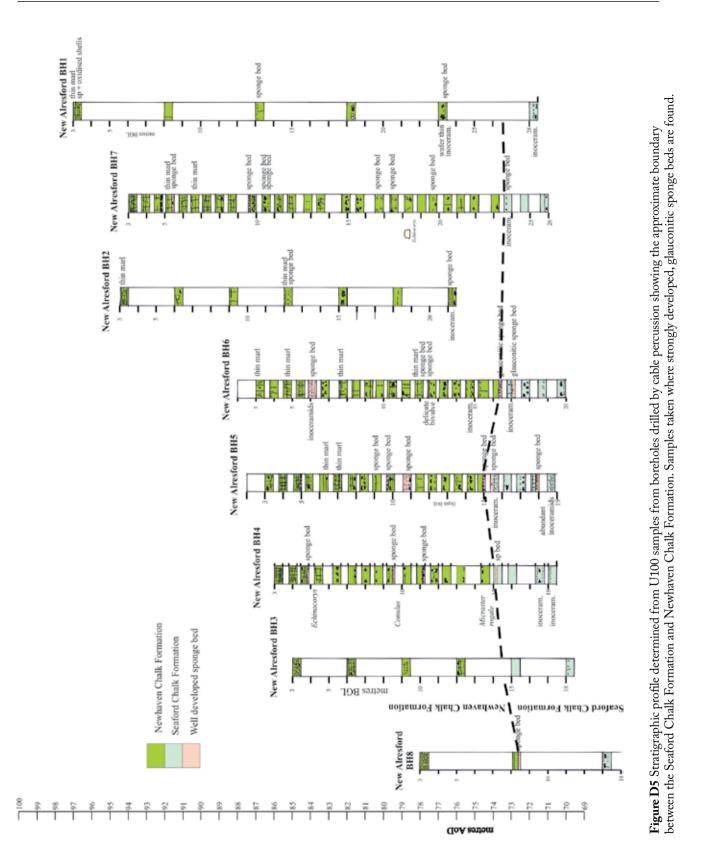
**Figure D2** New Alresford Borehole 4 (BH4). (A, B) Opened U100 sample depth 3.80–4.25 m. (C) Opened U100 sample depth 8.5–8.95 m. (D) Opened U100 sample depth 9.5–9.60 m, split to show degree of fragmentation of core. (E) Opened U100 sample depth 9.5–9.60 m before splitting looks like good, slightly orange-stained core. (F) Opened U100 sample depth 12.20–12.65 m before splitting looks like good, clean white core. (G) Opened U100 sample depth 12.20–12.65 m after splitting looks like good, clean white core that has been turned to putty by percussion drilling and a flint. (H) Opened U100 sample depth 12.20–12.65 m after splitting looks like good, clean white core that has been turned to putty by percussion drilling and a flint. (H) Opened U100 sample depth 12.20–12.65 m after splitting looks like good, clean white core that has been turned to putty by percussion drilling and a flint. (H) Opened U100 sample depth 12.20–12.65 m after splitting looks like good, clean white core that has been turned to putty by percussion drilling and a flint. (H) Opened U100 sample depth 12.20–12.65 m after splitting looks like good, clean white core that has been turned to putty.

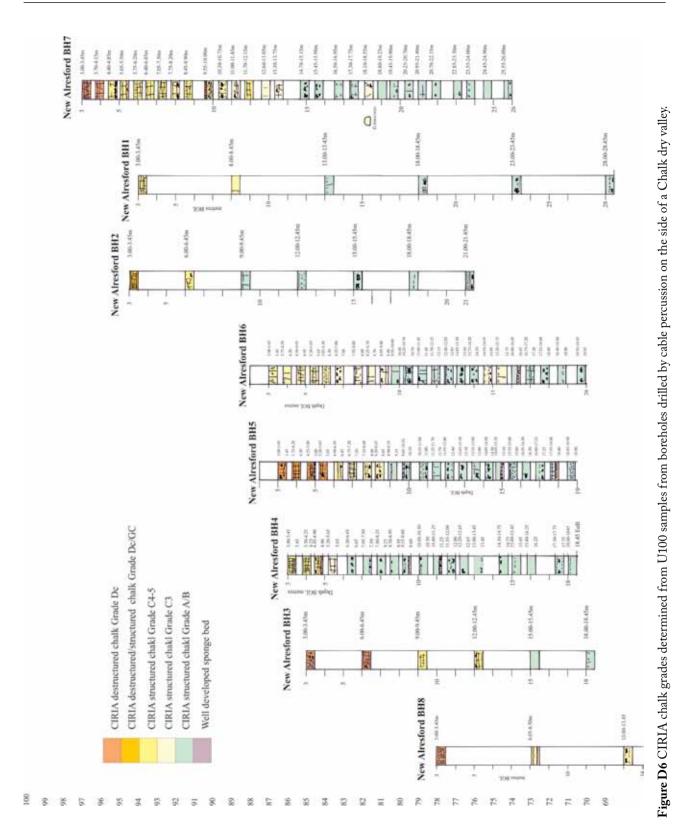
	New Alres	ford <b>B</b> H4				
Fossil markers			Fracturing, weathering and CIRIA Grade			
tree	3	3.00-3.45	Structured chalk with lightly, red, iron-stained joints speckled with MnO, very weak, low density CIRIA Grade C4-5			
ŭ		3.45	Structured chalk with lightly, red, iron-stained joints			
E	1日年	3.50-4.25 4.25	speckled with MnO, very weak, low density CIRIA Grade C4-5			
h B	7-1-5	4:45-4.90	Structured chalk with lightly, red, iron-stained joints speckled with MnO, very weak, low density CIRIA Grade C3-4			
Large, crushed	5-	4.90 5.20-5.65	Strongly developed red, iron-stained sponge bed Structured chalk with very slight, red, iron-stained joints			
Echinocorys		5.65	speckled with MnO, very weak, low density CIRIA Grade C3			
		6.20-6.65	Structured chalk with no, red-stained joints completely			
	<i>a d a</i>	6.65	turned to putty or fractured by drilling low density CIRIA Grade A/B			
		7.05-7.50	Structured clean white chalk turned to putty or fractured by			
	111 - 11 - 11	7.50 7.80-8.25	drilling with a few lumps of low density CIRIA Grade A/B			
	- <del>6</del> •	8.25 8.50-8.95				
Crushed echinoid		8.95 9.15-9.60				
cf. Conulus	71+719-77	9.60	Red, iron-stained sponge bed			
	10-1// •	10.05-10.50	Red, iron-stained sponge bed and flint			
		10.50 10.80-11.25				
Possible marker	RCP BRAD	11.25	Strongly developed red, iron-stained sponge bed and flint			
sponge bed		11.55-12.00	Strongly developed Zoophycos flints			
	8 V P	12.00 12.20-12.65	<b>B</b> 2 <b>FF</b>			
	•	12.65 13.00-13.45				
		13.45	Strongly developed Zoophycos flints			
		13.45	strong, at the book years and			
Micraster cf M.rogale		14.30-14.75				
Micrusier (1M.rogue	15	14.75				
		15.45				
		15.80-16.25				
		16.25				
Abundantinggamid		17.30-17.75				
Abundant inoceramid shells Abundant inoceramid	19	17.75 18.00-1845				
shells		18.45 EoB				

**Figure D3** New Alresford Borehole 4 illustrates the problems with assessing CIRIA chalk grade with depth as the solid chalk becomes more pulverised to putty by the drilling and U100 sampling method; assessment of the structure therefore becomes more speculative. The CIRIA grade potentially improves with depth, but the U100 samples yield poorer quality material. With care, fragmentary evidence of fossils and lithology such as sponge beds and types of flint can also be found in the core. Such evidence for stratigraphic level, vital when constructing a ground model, is rarely, if ever, recorded on such logs.



**Figure D4** New Alresford Borehole 1, illustrating the often widely spaced U100 samples around which the geology for a site is assessed. As the CIRIA chalk grade improves with depth, so the solid chalk becomes more pulverised to putty by the drilling and sampling method and the assessment of structure becomes more speculative.





## APPENDIX E

## SONIC DRILLING IN CHALK

Sonic borehole-drilling uses variable, high frequency (up to 150 Hz) resonate energy to advance the core barrel and/or casing. The resonate energy reduces sidewall friction between the drill string and the surrounding formation and focuses energy at the drill bit, increasing drill-bit progress by up to twice that of conventional drilling methods. Sonic drilling can also progress without the addition of drilling fluids such as water. Although sonic drilling has been around for some years it has only recently been applied in site investigations in the UK and is only just being considered as a method for use in chalk. Sonic drilling has been successfully developed for recovering core samples of poorly consolidated sediments traditionally considered very difficult to obtain by conventional rotary methods including gravels, loose sands and alluvium.

Potential advantages of sonic drilling include:

- Dry-drilling could potentially be an advantage in chalk as additional water can increase degradation resulting in a putty texture and some environmental conditions require the Chalk aquifer to be protected. Also, dry drilling would be useful where the chalk pore-water chemistry needs to be analysed for potential contaminants.
- 2. It has also been suggested that as sonic core recovery is close to 100% and depth deviations are less than 1%, difficult interfaces between poorly consolidated sediments and bedrock such as chalk can be recovered intact at correct depths. The engineering condition of chalk at this interface is often critical to assessment of tunnel-crown stability, foundation design including pile depth required and slope stability. Defining CIRIA grade correctly at this interface is, therefore, vital.
- 3. Similarly, it is suggested that CIRIA grade D chalks that have been degraded to a mixture of fragments of various sizes in a matrix of fines can be recovered by this method.
- 4. Most sonic drill rigs have the facility to change directly from sonic drilling to conventional

geobore-S coring as soon as structured chalk is encountered, without loss of core over the change-over interval.

The problem with chalk is that the pore structure breaks down readily with the introduction of any energy. Water molecule Van der Waals bonds that link chalk grains break under stress and resonate energy is likely to break these bonds. As an example, sonic baths are frequently used to clean chalk fossils and merely two seconds in a sonic bath can reduce enclosing chalk to fines. So far, few examples of chalk core obtained using sonic drilling methods have been seen and it is uncertain how much degradation resonate energy causes. The cores that have been seen are suspected to have come from already degraded chalks. A trial drilling exercise is needed where well-structured CIRIA grades A, B and C chalks are known to be present to see if these grades can be recovered and adequately logged to define the boundaries to the CIRIA grades using sonic drilling.

Known issues with sonic drilling that might affect the quality of recovery in chalk include:

- 1. At depths of around 18 m and 30 m 'resonance' can cause damage to the liner as well as the core (Figure E1)
- 2. Inclined boreholes may have greater difficulty in recovering intact chalk because the wave energy will focus along the drill string rather that at the drill bit head causing more extensive chalk degradation in comparison to a vertical borehole.

As a relatively new technology the technique of sonic drilling is bound to develop and it may be that experiments with different ranges of resonate energy, sizes of bits, drill string and liner will eventually yield reliable results in chalk. The relatively small diameter core so far studied (Figure E2) may be a partial cause of the almost complete destruction of the chalk sections of core using the sonic method. Larger diameter coring may be part of the answer. Conventional cores from a borehole nearby and from similar depths illustrate the presence of structured chalk throughout (Figure E3). Sonic drilling has successfully recovered highly disturbed chalk mixed with sandy sediments that might have otherwise been washed away in the flush during conventional rotary coring. This has provided the evidence for a highly disturbed zone of geology at unusual depths that might otherwise have been lost. To prove that the sonic drilling method can successfully core Chalk to provide adequate material for determining lithology, stratigraphy and CIRIA grade a site needs to be chosen where *the in situ* structure of the Chalk is known and compared with conventional core from an adjacent borehole.




Figure E1. Types of core 'disturbance' produced by sonic coring. A. Core-liner and sediment disturbed by 'resonance' at around 30 m depth. B. Fine sands between gravel horizons showing signs of disturbance that may be related to drilling. C. Degraded white chalk with flints (CIRIA grade Dm) that may have had more structure not recovered by this drilling method.



progressively down into less weathered chalk

indications of structured, solid chalk turned to putty by drilling method 80.00 m EoB

Figure E2. Examples of sonic core from chalk with 100% core recovery. However, there is little evidence of any structure in the chalk and the 'putty' matrix of fines increases downwards into what was probably better grades of chalk.




Figure E3. Traditional rotary core from a borehole near the sonic cored hole shown in Figure E2 illustrates structured chalk even where the core is degraded by drilling through flints or weaker beds.